Survey Map


In order to preserve the scale, the map should be printed in colour onto A3 paper.

When printing, select 'Actual size'. Do not select 'Fit' as this will re-size the map. You may need to change the paper size to A3. Ensure the orientation is Portrait.

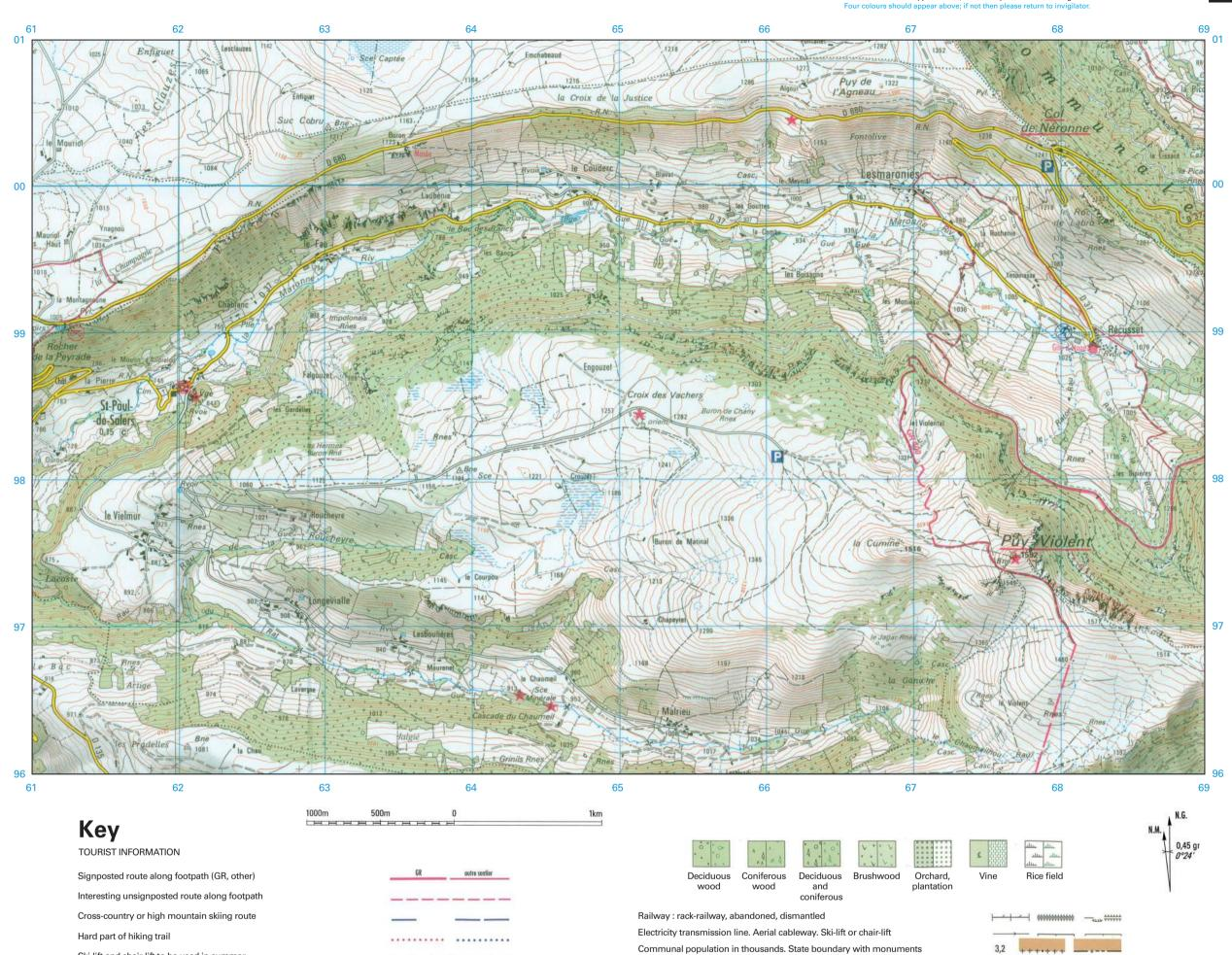
https://xtremepape.rs/

1:25000 Scale

St-Paul-de-Salers





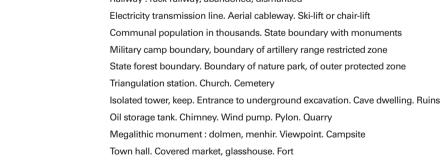


Ski-lift and chair-lift to be used in summer

Boundary of restricted zone

Refuge hut or overnight stopping place with keeper, without keeper. Shelter Campsite. Riding centre. Climbing site with facilities. Hang-gliding area Leisure area. Tennis. Golt

Cross-country skiing centre. Yachting harbour. Anchorage. Sailing sports Canoeing (launching place). Swimming-pool. Bathing-place



† 51 Mine Cave E 0

Resort with tourist interest

City of artistic interest. Spa, openair, winter sports, seaside resort

Town of tourist interest, activity centre, notable site or building

Notable monument. Place of interest. Tourist information centre

Station or stopping-place open to passenger traffic

Prohibited road for motor vehicles. Parking area

Saint-James way

Motorway : tollgate, service areas, resting areas

Dual carriageway

Main road

Other road regularly maintained

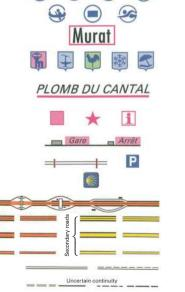
Other narrow road : regularly maintained, not regularly maintained Cart track. Footpath

Road under construction. Road tunnel

Road : on embankment, in cutting. Road and track lined with trees

Earth bank. Unidentified linear feature. Hedge

Railway : double track, single track. Electrified railway. Narrow gauge track



===

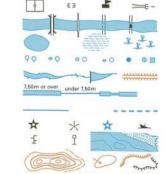
+++++++ -

Ø

R

rts ground. Tennis. Refuge. Ski jump Bridge. Footbridge. Ford. Ferry Perennial body of water. Area liable to flooding. Marsh or swamp Spring. Fountain. Well. Cistern. Water tower. Water tank Stream lined with trees. Cascade. Dam. Dike Navigable canal, feeder. Lock. River. Seasonal streams Lighthouse. Light. Lightship. Wreck Semaphore. Beacon. Depth contours are taken from the SHOM maps

Contours at 10m. vertical interval. Depression. Slope



ESPACE IGN 107 RUE LA BOÉTIE 75008 PARIS - www.ign.fr

RÉALISÉ ET ÉDITÉ PAR L'INSTITUT GÉOGRAPHIQUE NATIONAL. © IGN PARIS 2007. ÉDITION 4. © FFRP 2007 pour les tracés des itinéraires de randonnée et de promenade GR®, GR Pays®, PR® (marques déposées par la FFRP). Toute reproduction interdite. Achevé d'imprimer Octobre 2007 - Dépôt légal Octobre 2007